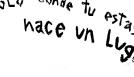




sola donde tu estas hace un Lugar

00_Area of intervantion





Contourn lines



Buildings

Streets

Open spaces



Aerial view from south

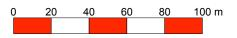


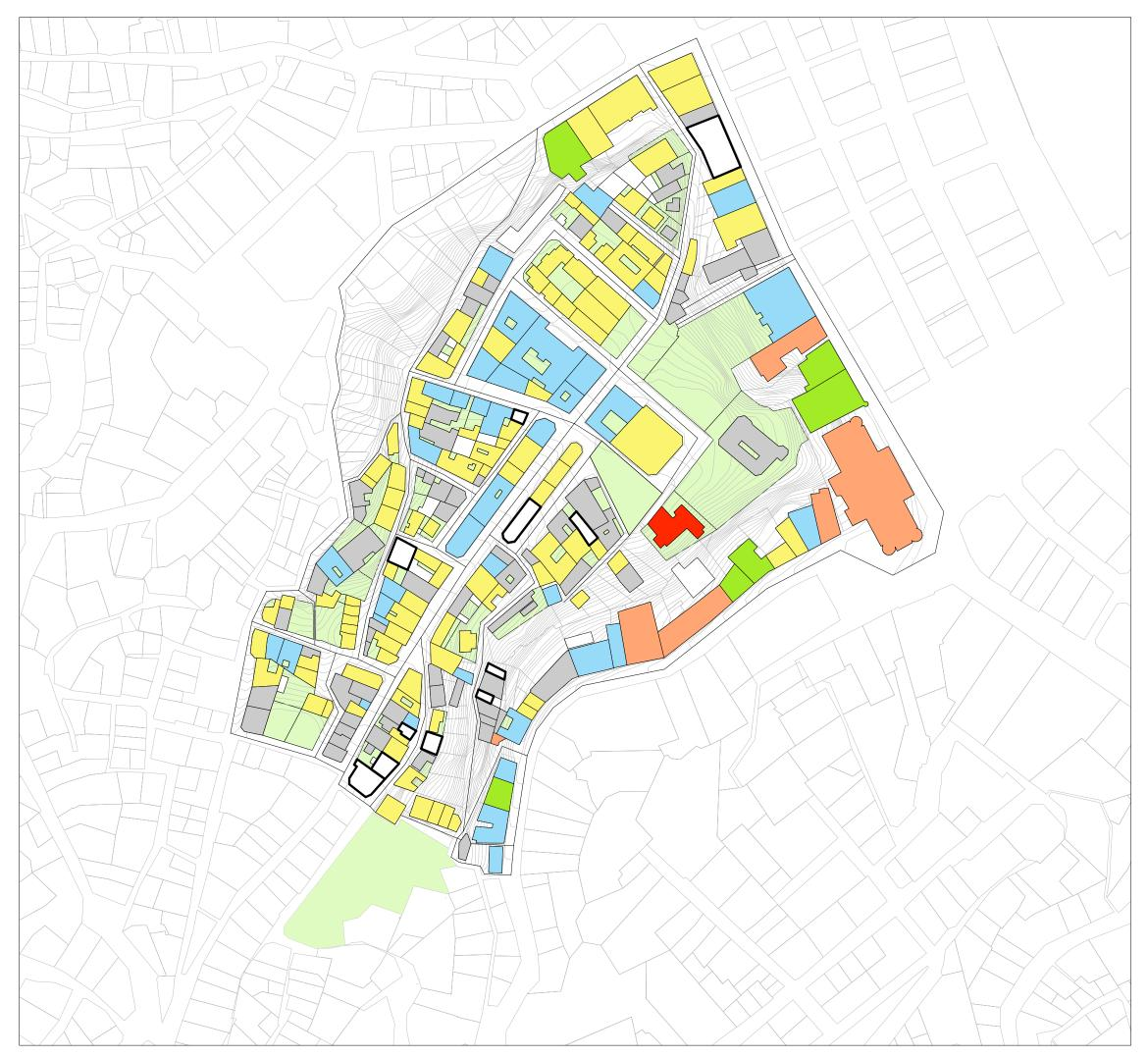
Aerial view from north



Aerial view from east





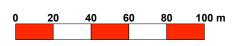




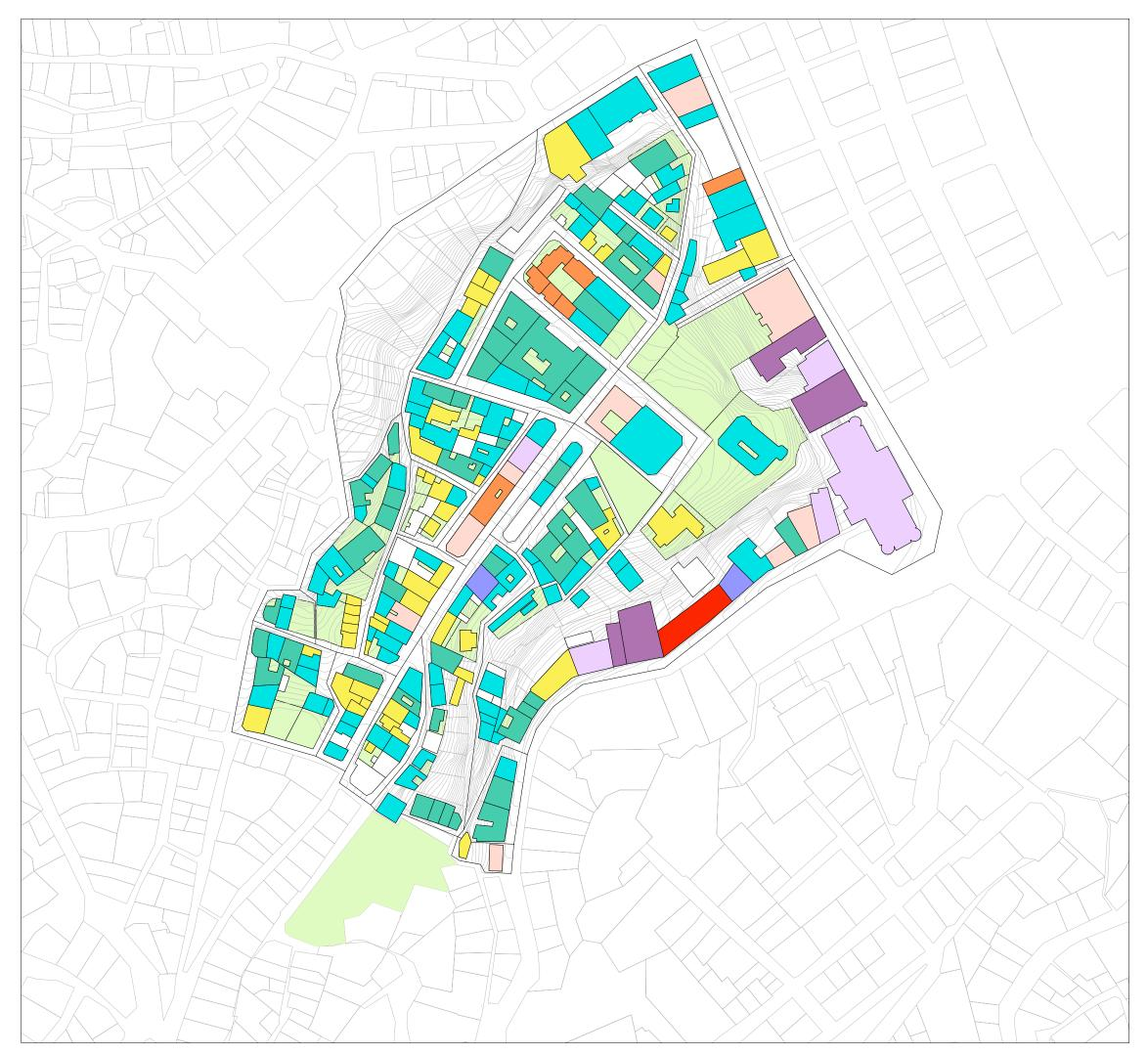
sola donde tu estas hace un Lugar

01_Height buildings

- 0 floor 5%
- 1 floor 30%
- 2 floors 44%
- 3 floors 16%
- 4 floors 2%
- 5 floors 2%
- 6 floors 1%









sola donde tu estas hace un Lugar 02_Architectonic styles Art nouveau

Eclectic

Art Deco

Local (vernacular)

Local-high (vernacular)



Neo-classic

Post-modern

Rationalism



Local-high (vernacular)



Eclectic



Local-high (vernacular)



Other

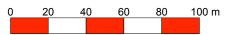


Rationalism



Eclectic









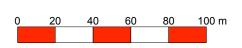


Other - 2%

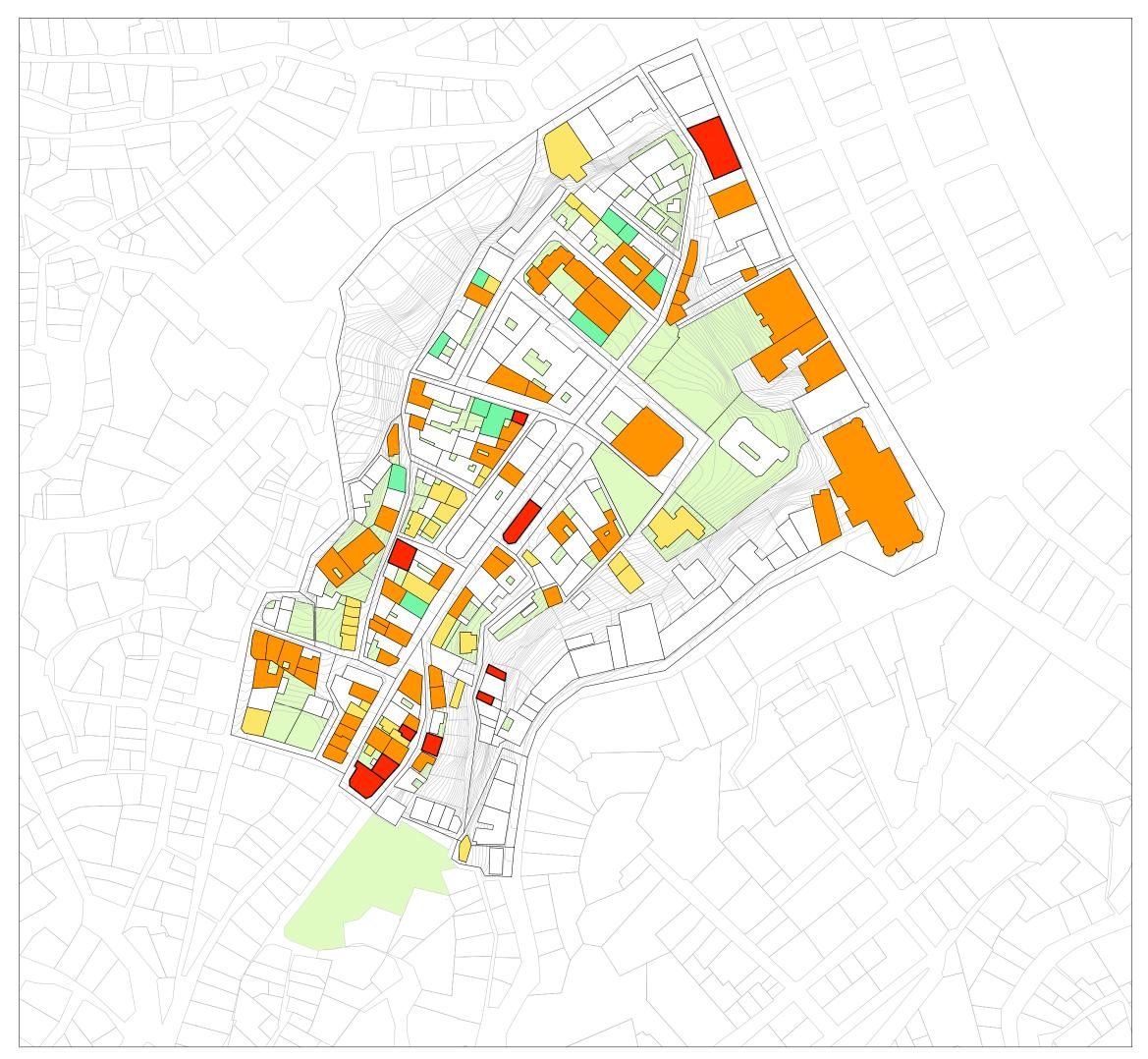
Residence - 76%

Service - 2%

Town commerce - 5%













Demolition

New building

Rehabilitation





Demolition



Rehabilitation

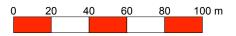


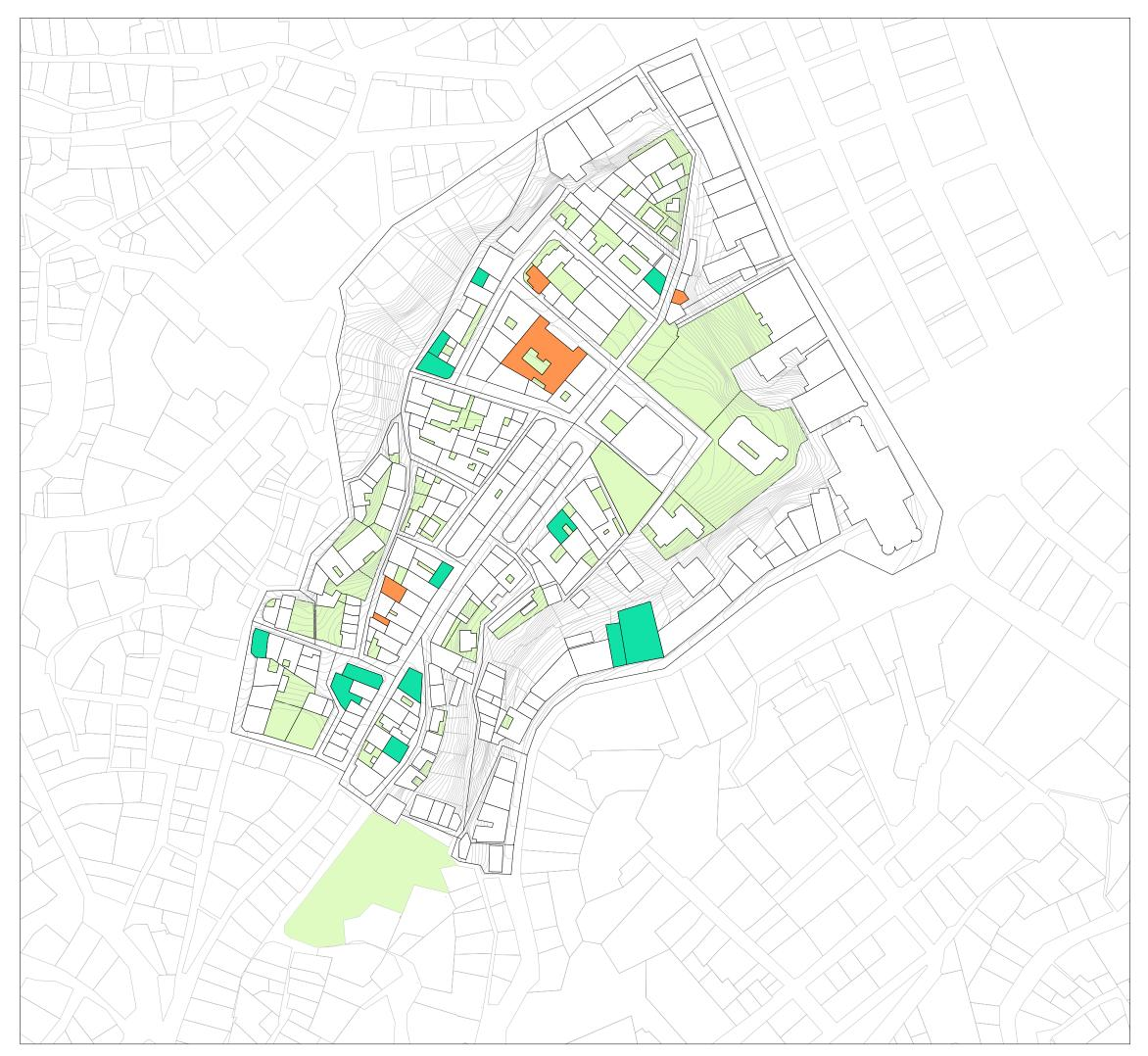
New building



Renovation









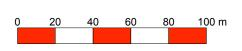
sola donde tu estas hace un Lugar

05_Building's additions



Horizontal addition inconsistent

Vertica addtion inconsistent









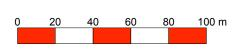
	5029	donde	• †,,	
06_Building's state of occupanc		hace	Vn	estas Lugar



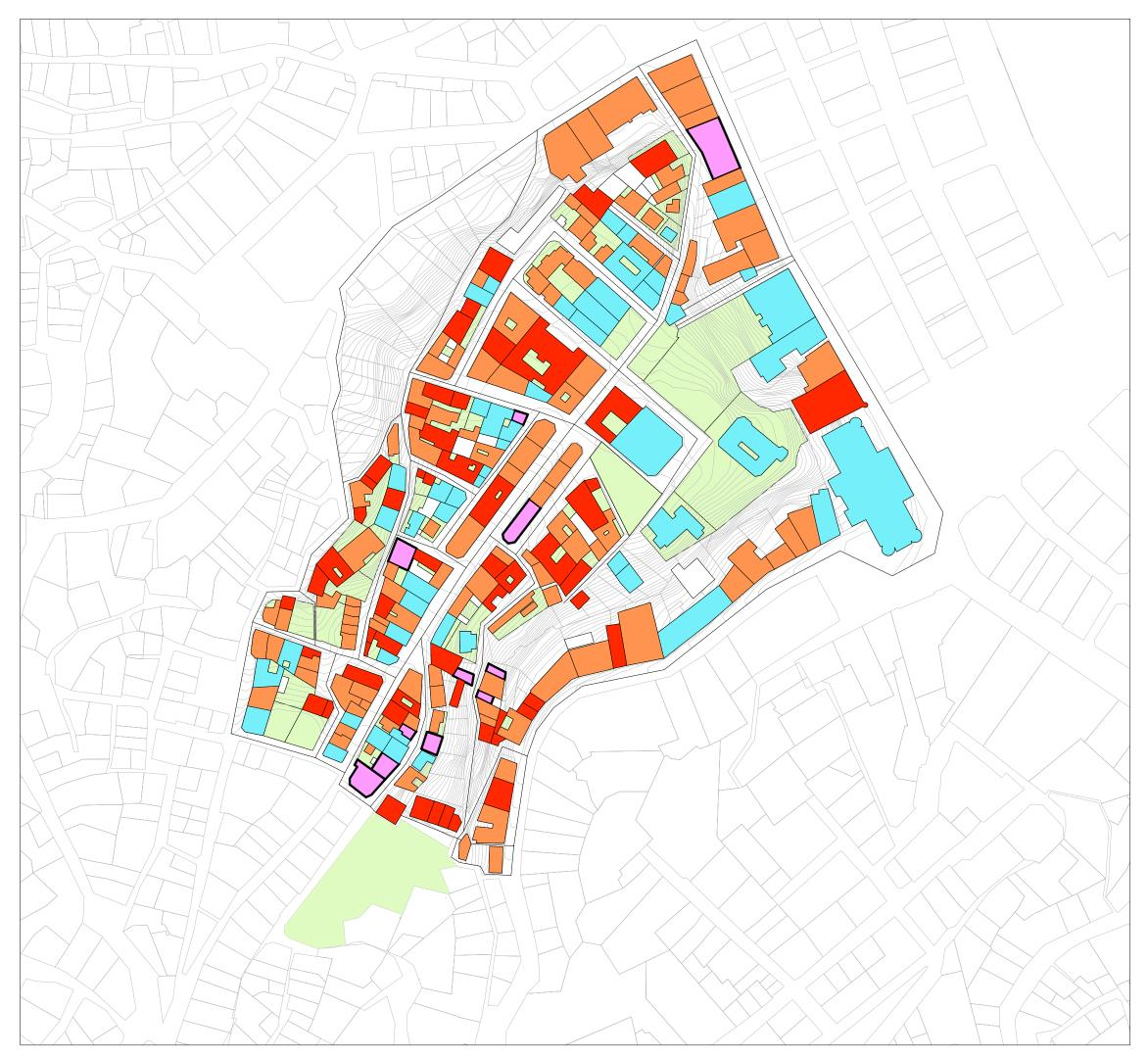
Lived - 80%

Not lived - 5%

Partially lived - 10%










07_Building's general conditions




Bad - 24%

Good - 22%

Ordinary - 49%

Ruin - 5%



Bad



Ordinary

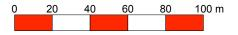


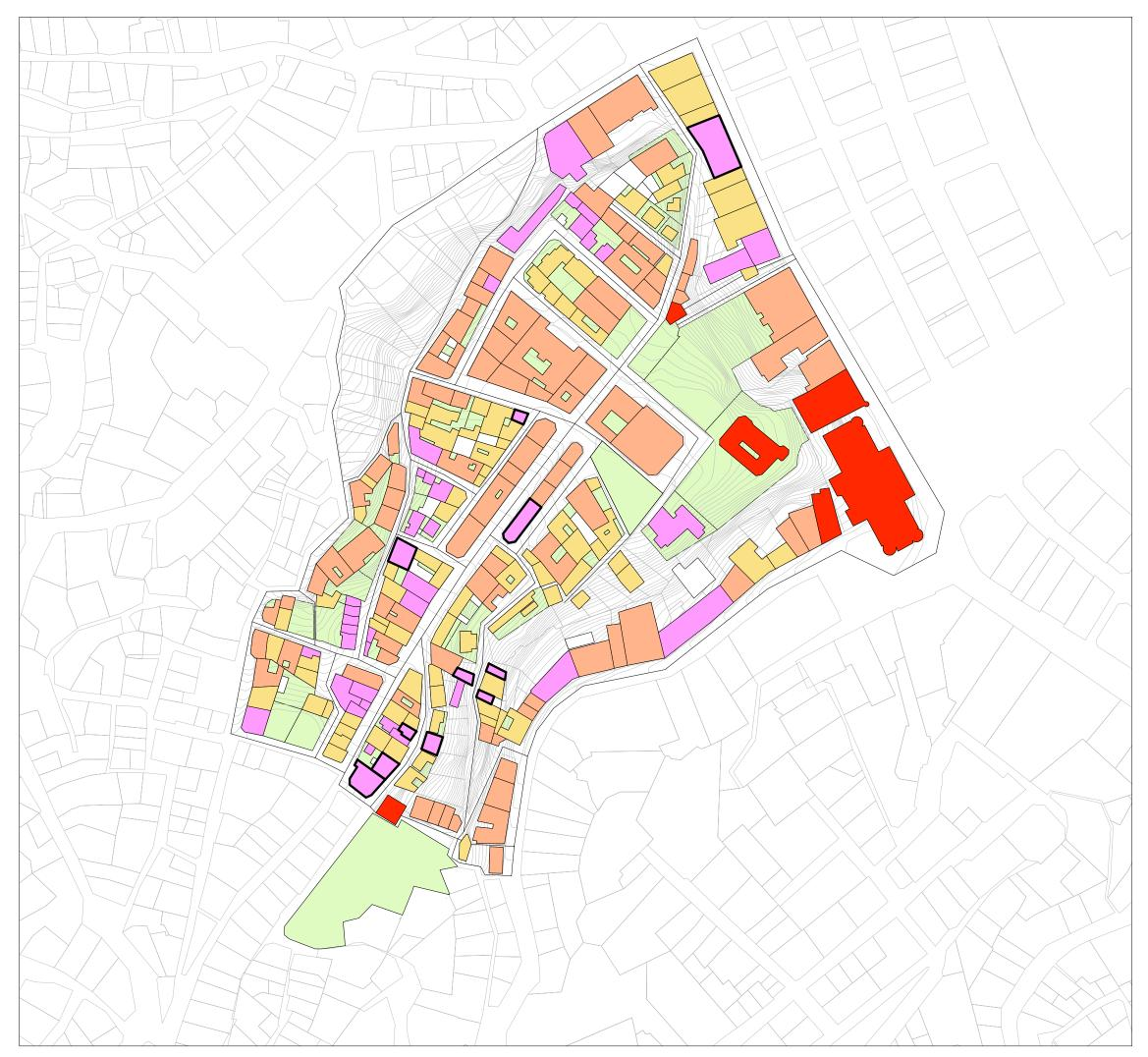
Good



Ruin










08_Building's level of integrations



Ruin

Outstanding





Contrast



Outstanding



Good integration

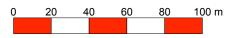


Strong identity



Contrast









sola donde tu estas hace un Lugar

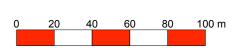
09_Open spaces

Open space high level of interest Courtyard

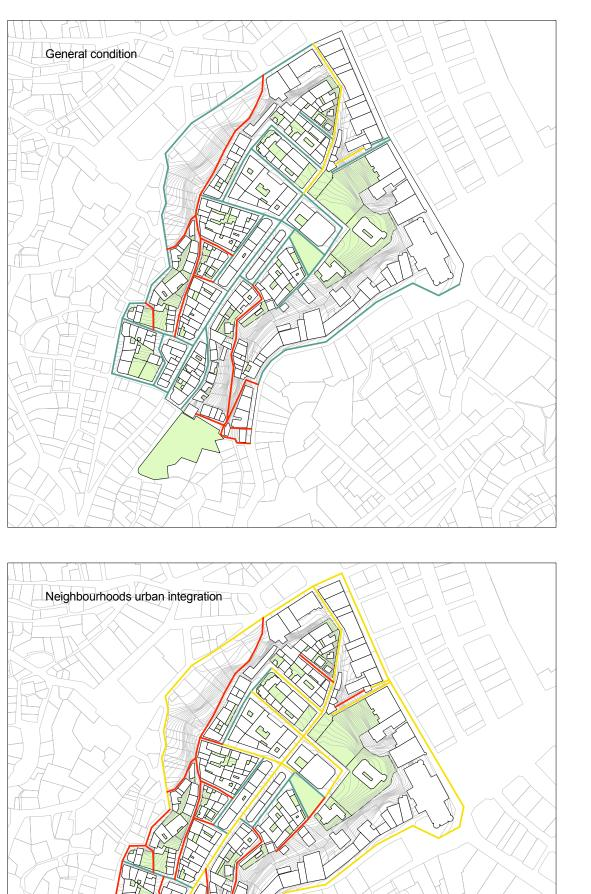
Garden

Square

Other













sola donde tu estas hace un Lugar

00_Streets and paths



Good





 \sim

Panoramic and pictoresque streets



Calle Villagran



Calle Castillo

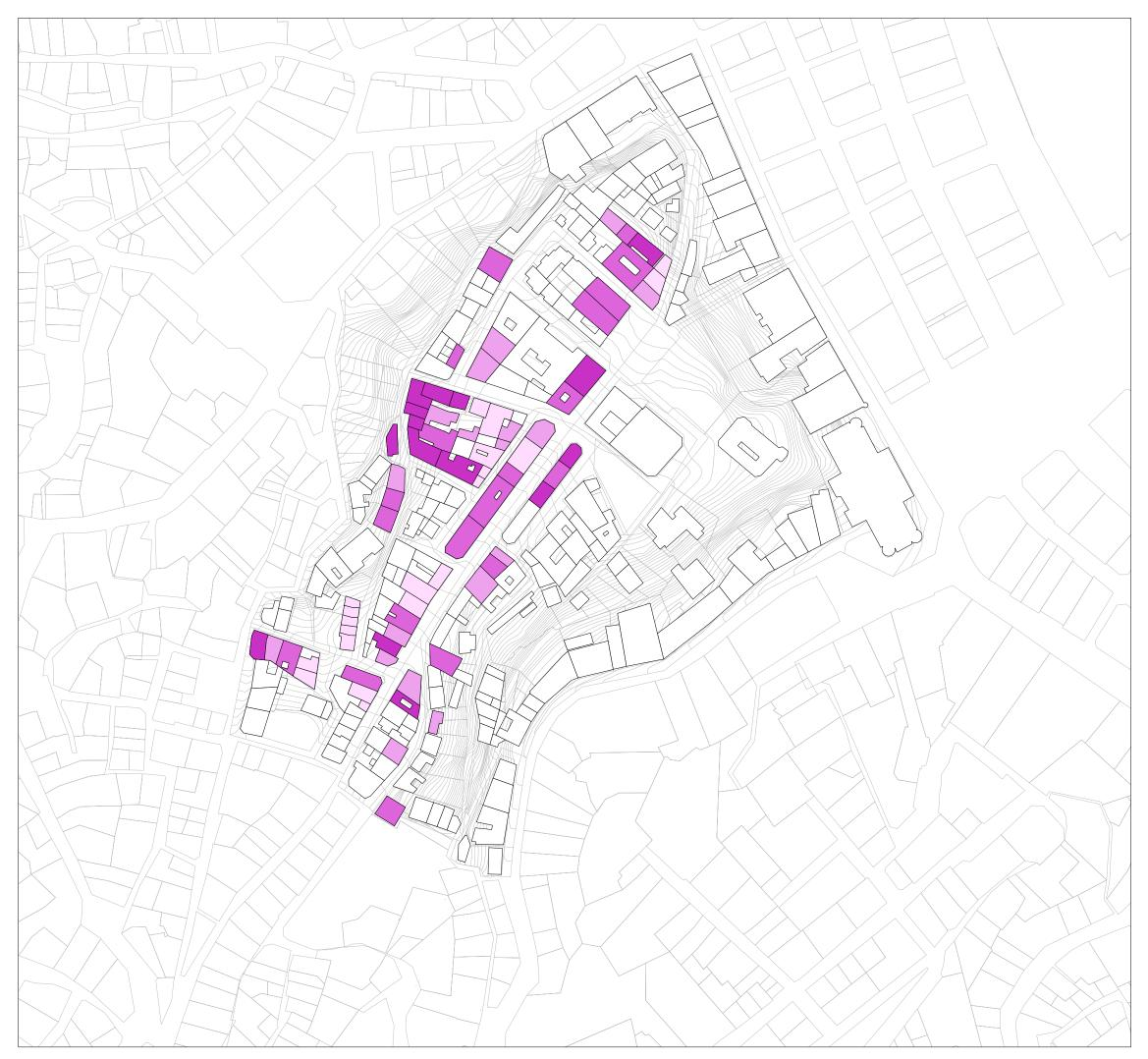


Ascensor Cordillera











sola donde tu estas hace un Lugar

11_Index of vulnerability

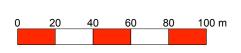


11% to 28%

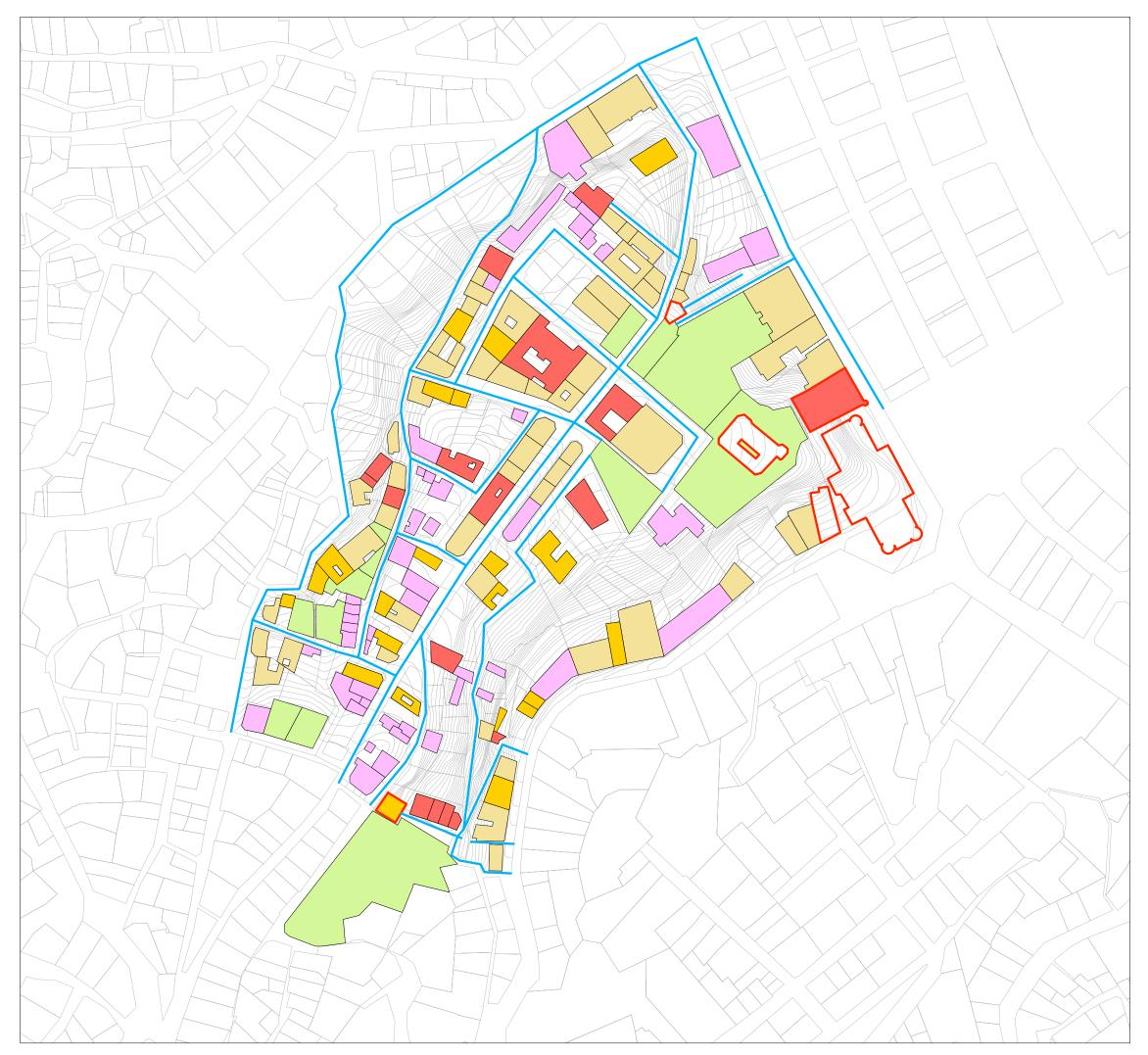
28% to 44%

44% to 58%

58% to 90%

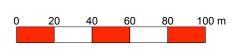




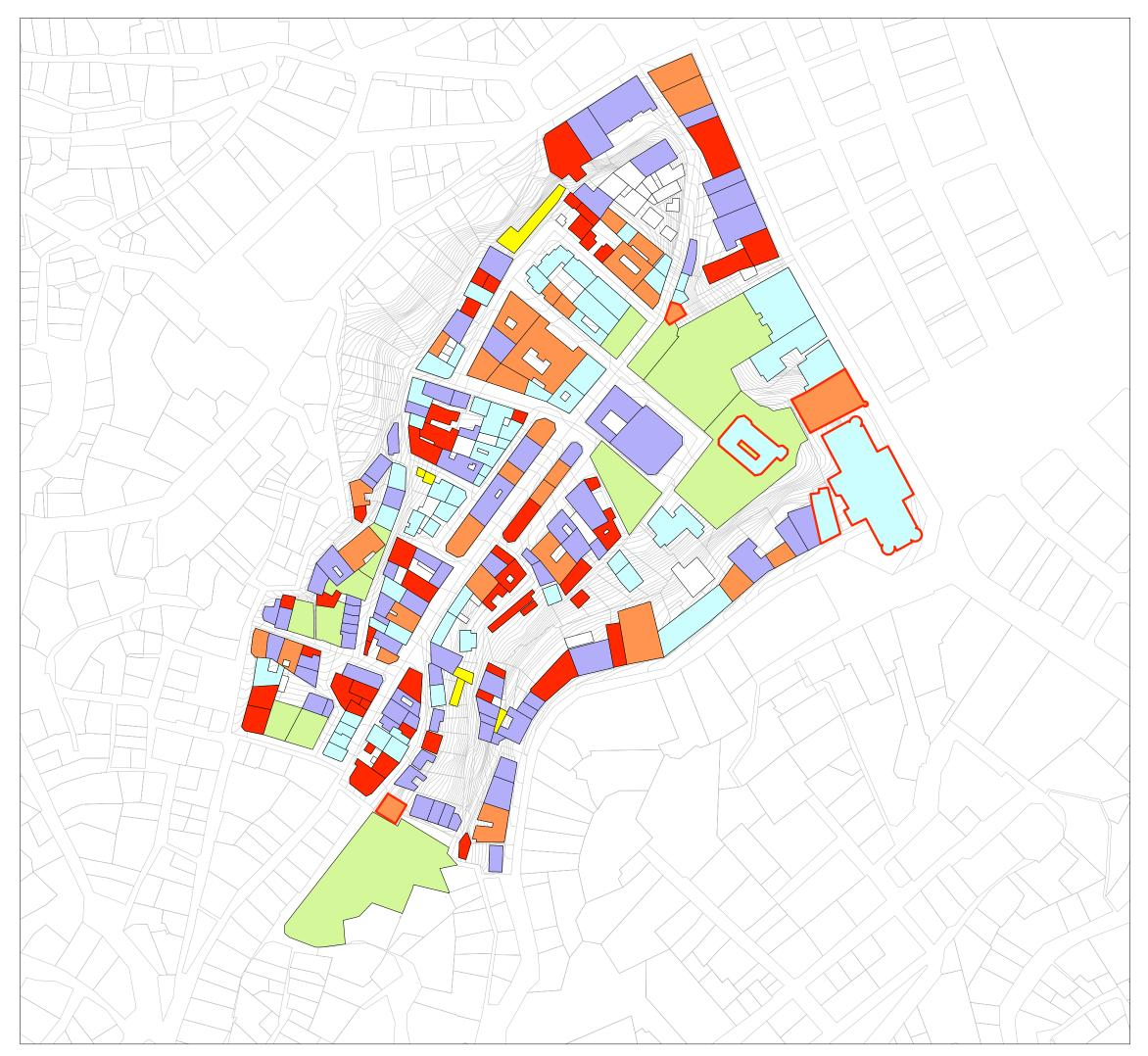




12_Synt	hesis of the information
	Outstanding buildings
	High architectural quality - Bad condition
	Medium architectural quality - Bad condition
	Building's strong identity with the urban environment
	Building's contrast with the urban environment
	Open spaces with high level of interest
\sim	Streets and paths with high level of interest





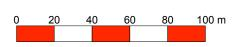




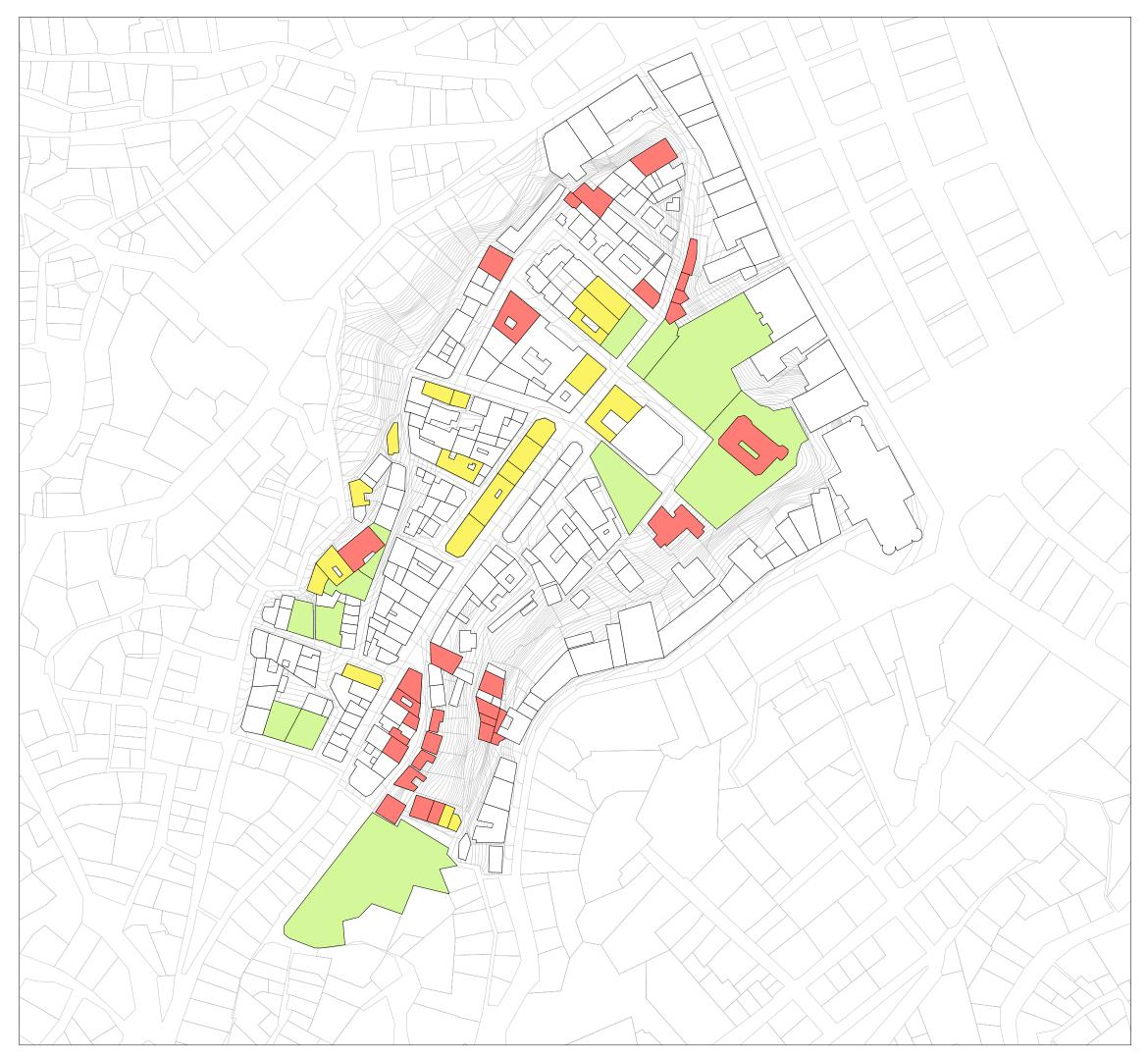
sola donde tu estas hace un Lugar

13_Intervention categories

Outstanding buildings
Restoration
Rehabilitation
Re-development
Demolition
Ordinary maintenance
Open spaces high level









solo donde tu estas hace un Lugar

14_Urban landmark system



Landmark In

Landmark Out

Open spaces high level

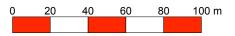


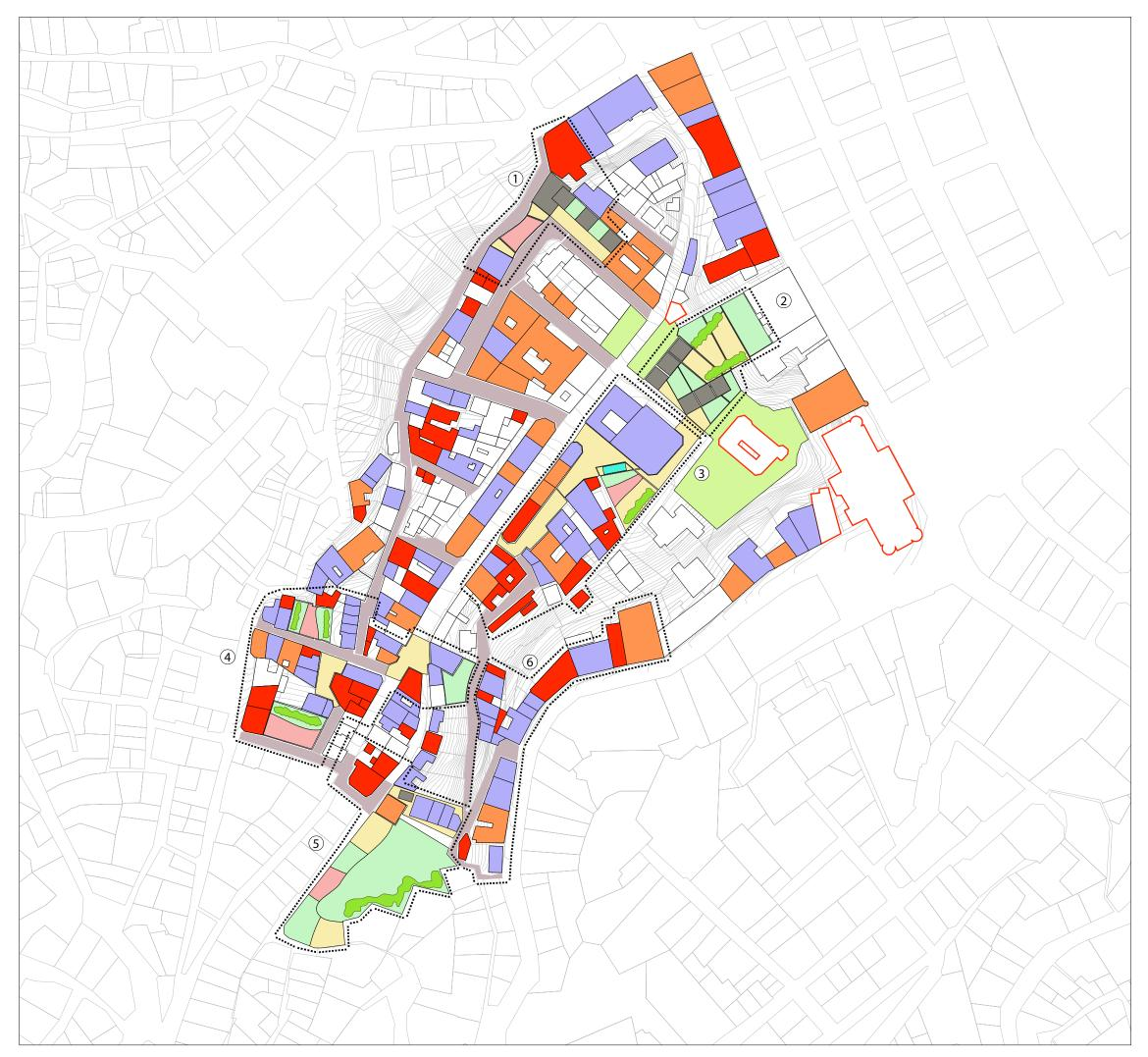
Landmark In



Landmark Out









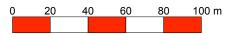
Hace un Lugar





6 Calle Tomas Ramos's area Services, commerce, housing







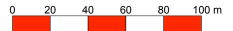


sola donde tu estas hace un Lugar

16_Project network

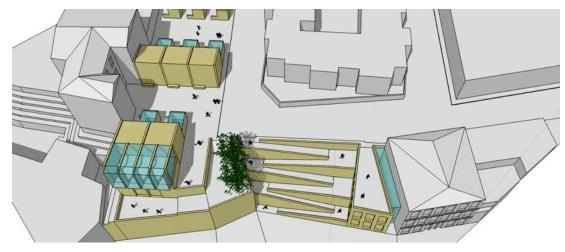




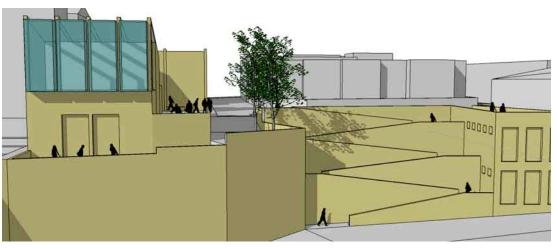




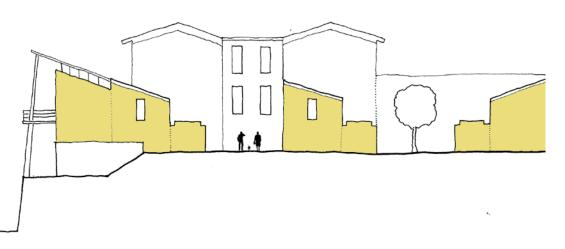
General layout



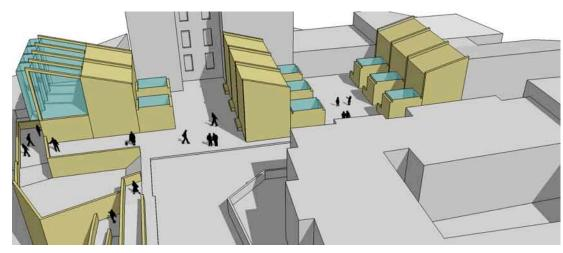
Aerial view of the project area



The new entrance to Cerro Cordillera through the Mirador Purcell



The public housing and the related open spaces - Elevation



The public housing and the related open spaces

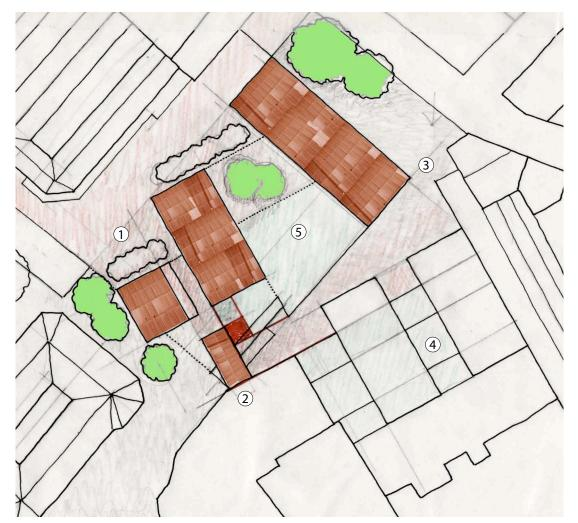


sola donde tu estas hace un Lugar

- 17_Mirador Purcell area
- (1) New social housing area
- (2) New entrance and Mirandor for the Cerro Cordillera
- (3) New building for tourist facilities or public function









Aerial view of the project area



The new entrance for the Lord Cochrane Museum and the public elevator



11 7111

The new entrance from Eleuterio Ramirez public square to the new research centre

General layout

Aerial view of the project area

January - February 2008



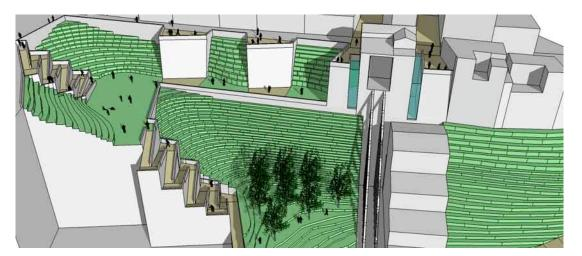
18_Lord Cochrane Museum area

- New entrance for "Lord Cochrane" Museum and 1 possible tourist facilities
- 2 New public elevator
- New entrance from Eleuterio Ramire square for the new housing and research area 3
- 4 Housing and research area
- (5) New "Lord Cochrane" Museum addition





General layout





Aerial view of the project area



- 19_San Agustin elevator area
- 1 Entrance from the Cerro to the new public park
- 2 Entrance from calle Ramon Tomas
- 3 New mirador and public space system
- 4 New public square
- (5) Redevelopment area. New building for tourism facilities



